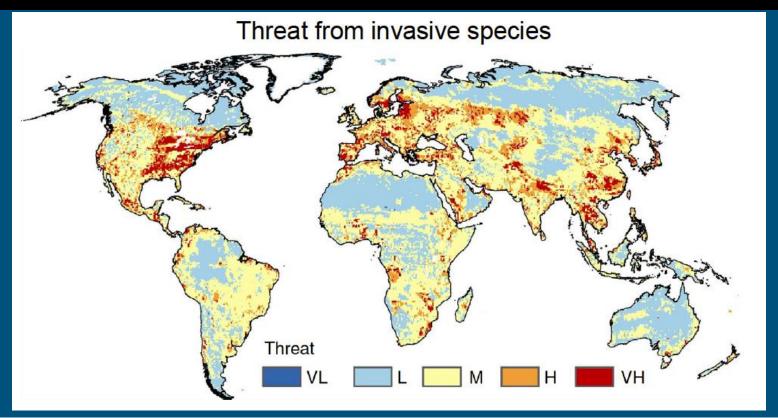
Be AIS AWARE: Mapping AIS Mayhem











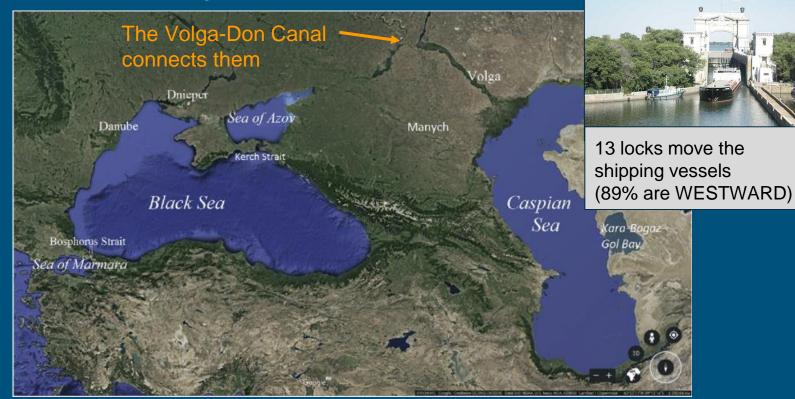


WHERE are zebra and quagga mussels native?





Zebra mussels are native to the Black, Caspian, and Azov Seas






Quagga mussels are native to the Dneiper River





WHAT makes these mussels so invasive?





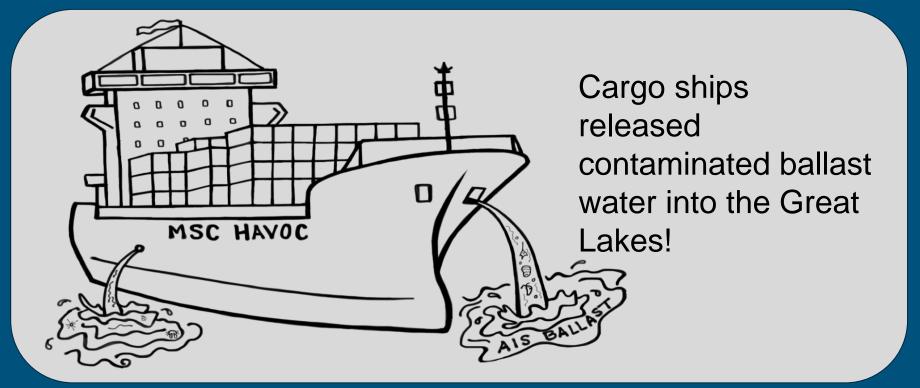
WHAT makes these mussels so invasive?







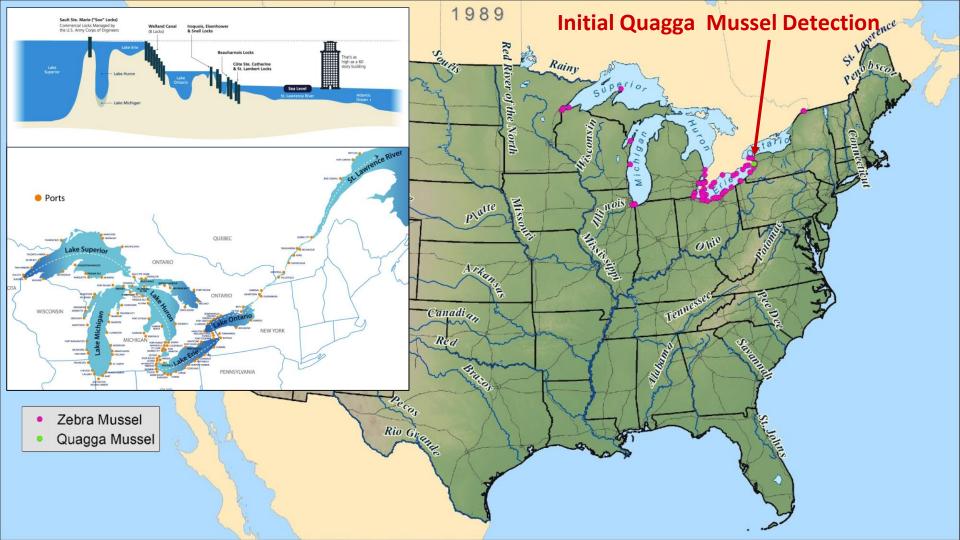
How did the invasive mussels get to the United States?

























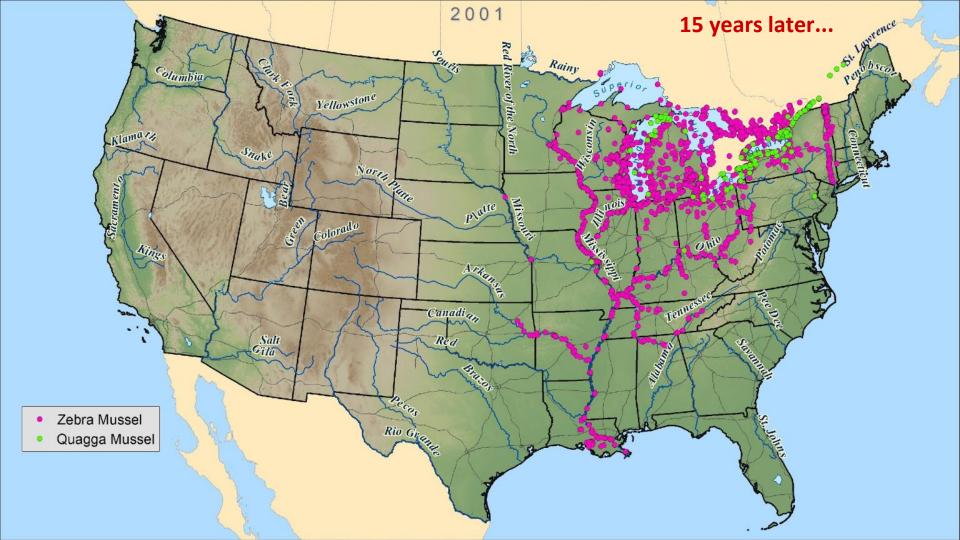


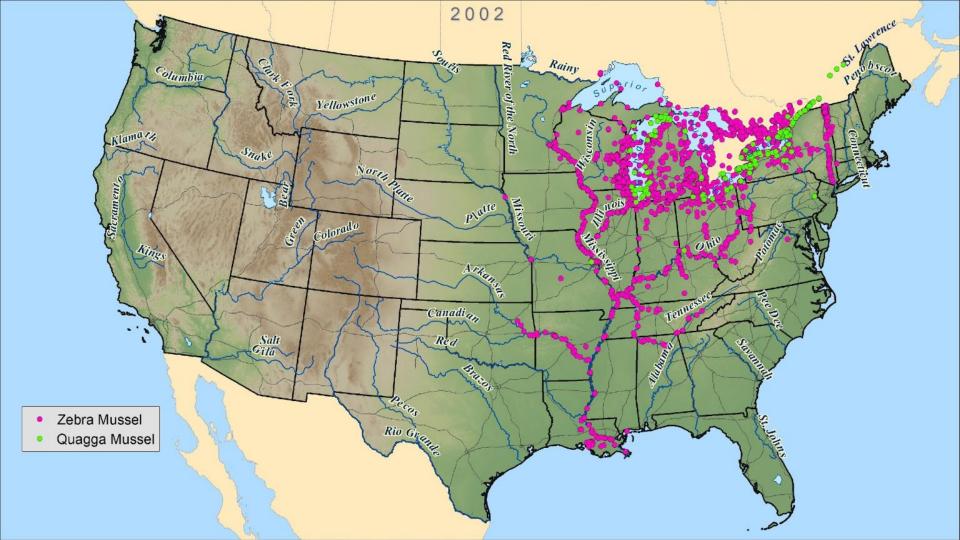


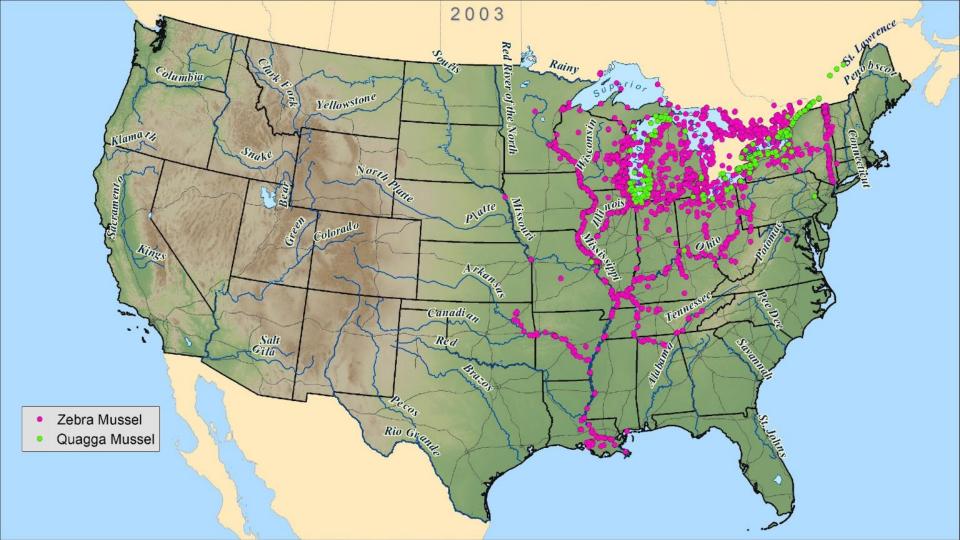


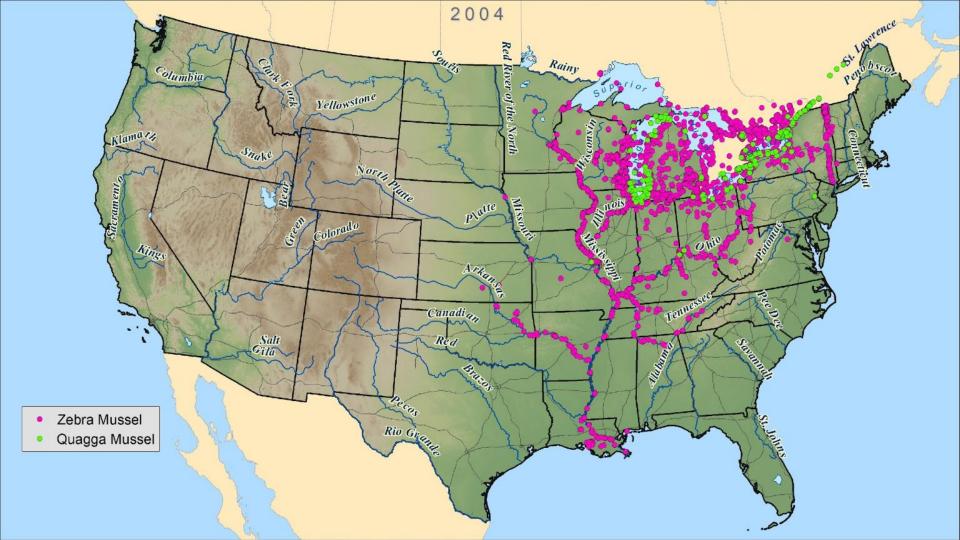


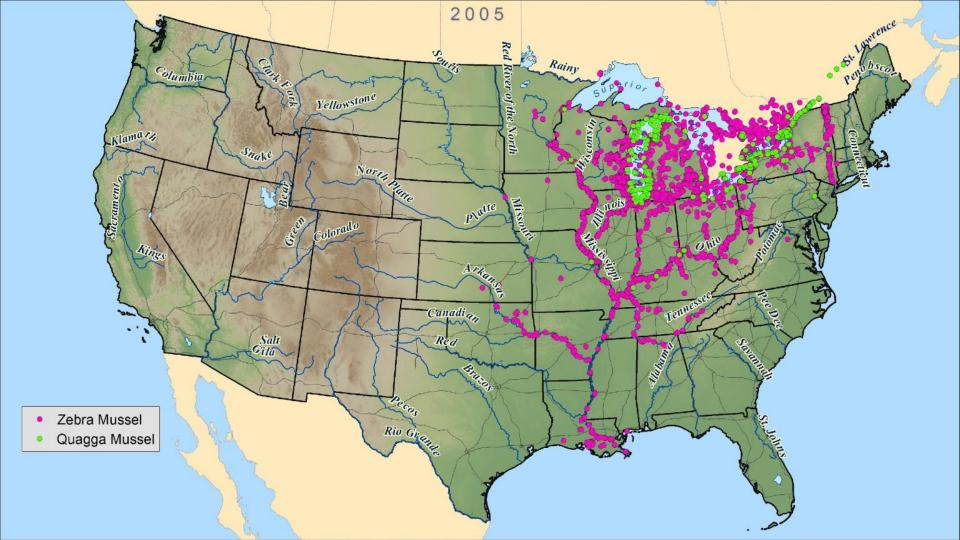


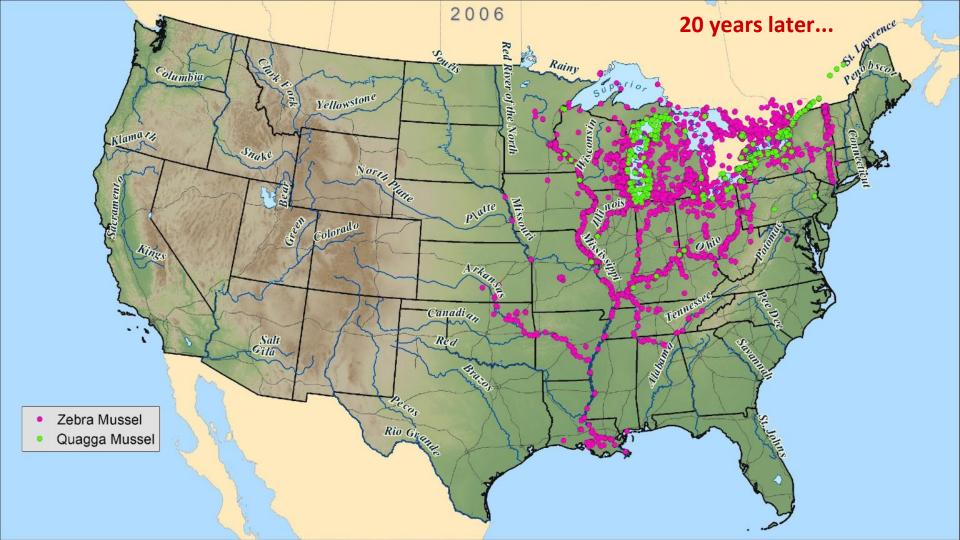


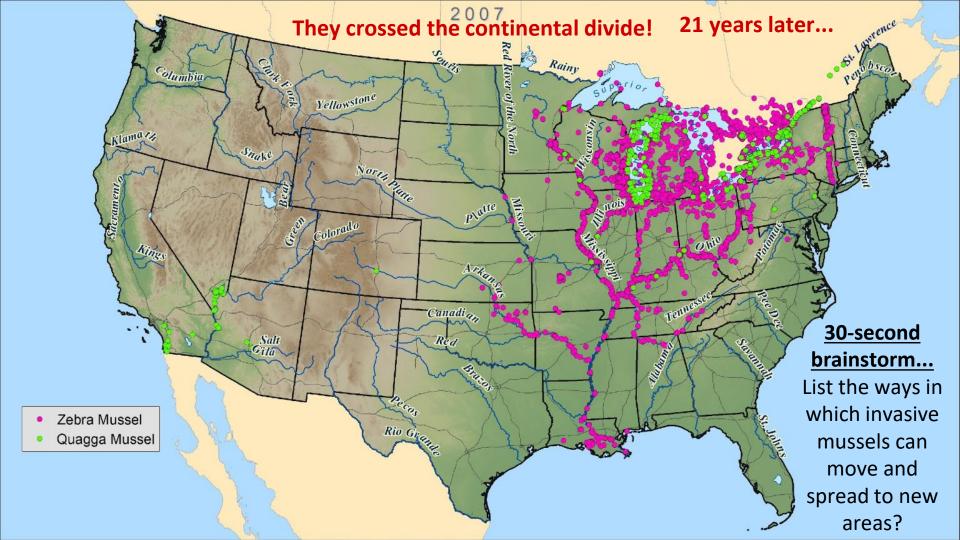








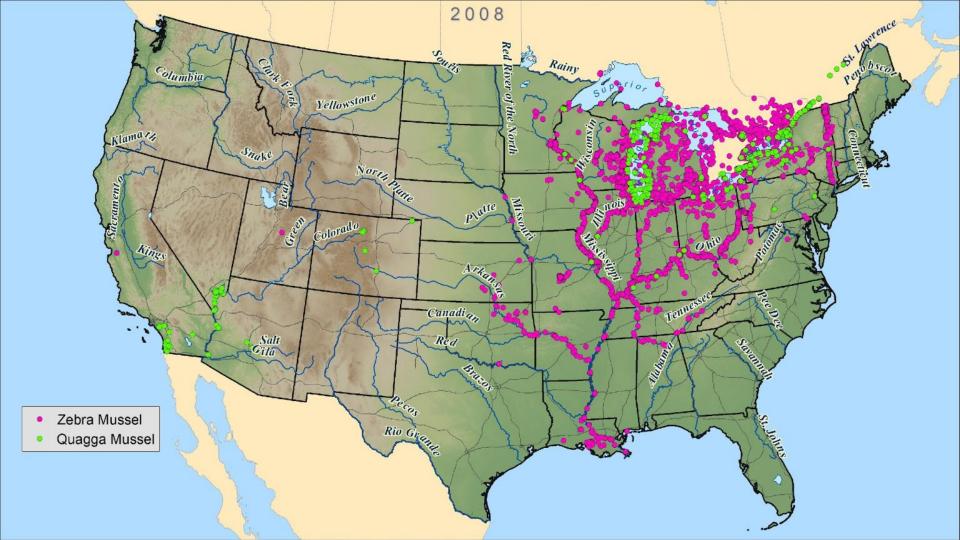


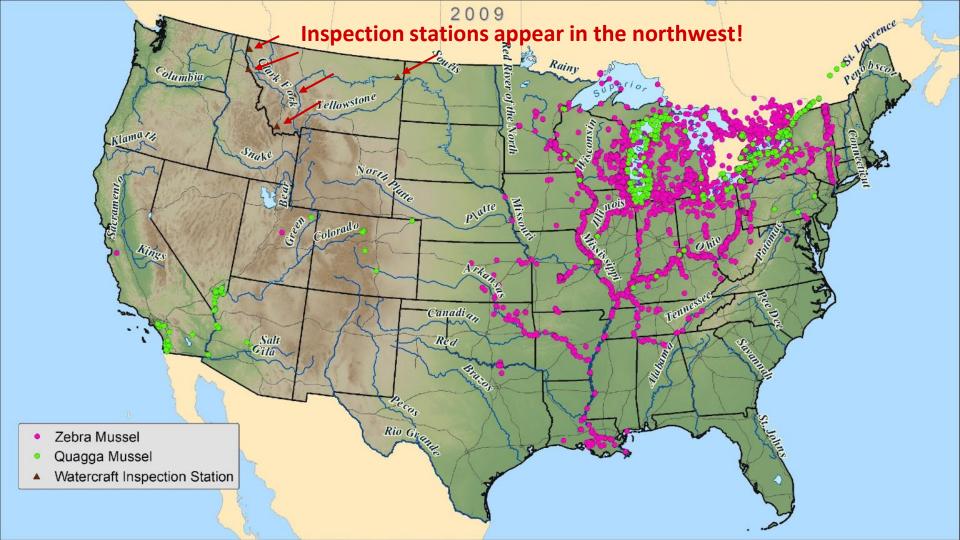


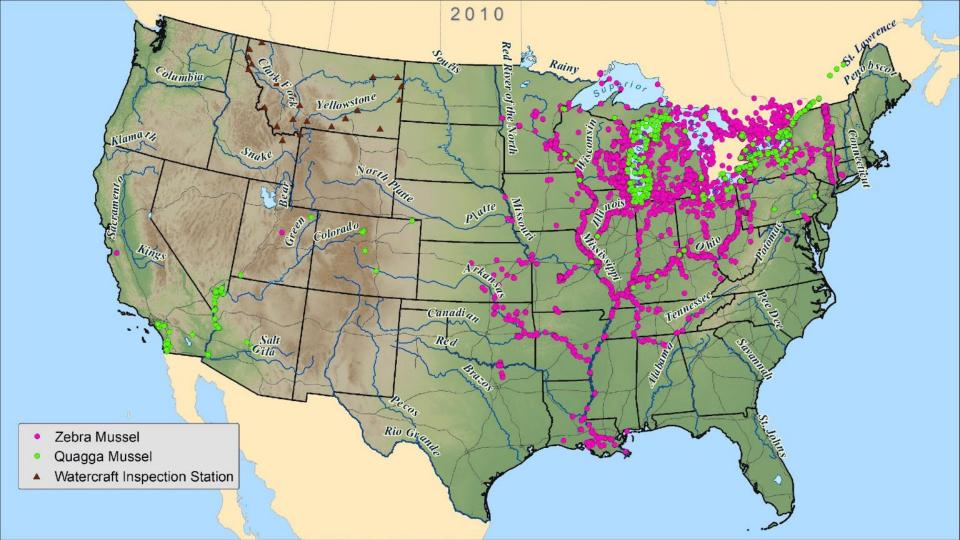


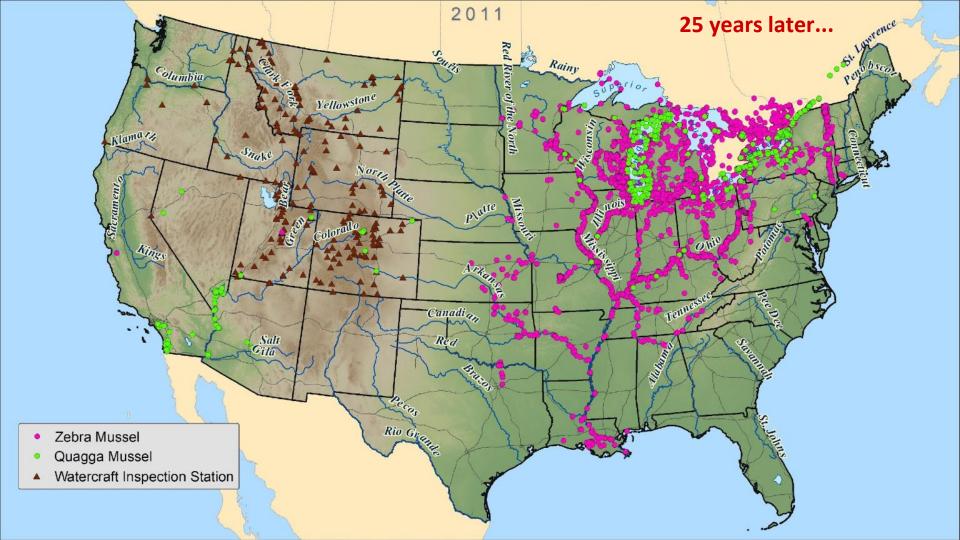
How Do Invasive Mussels Spread?

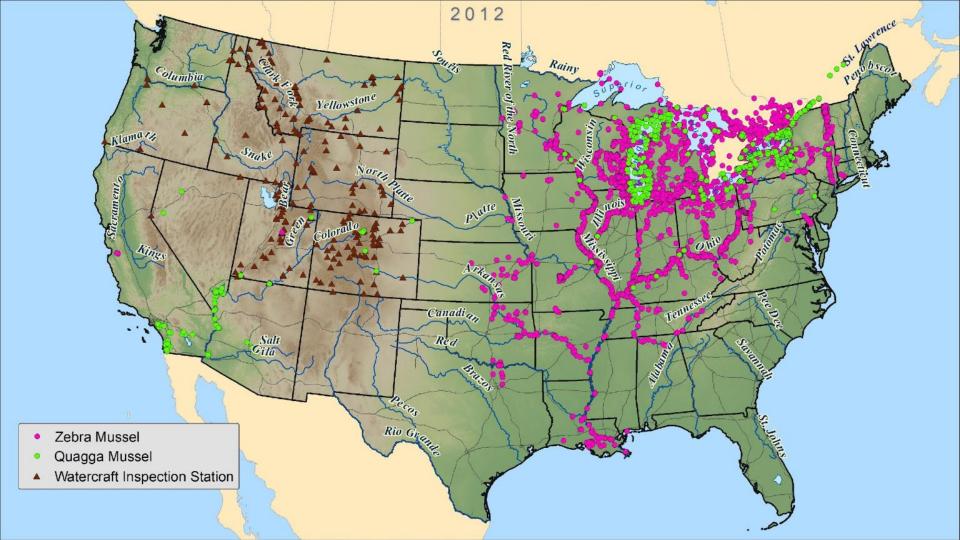


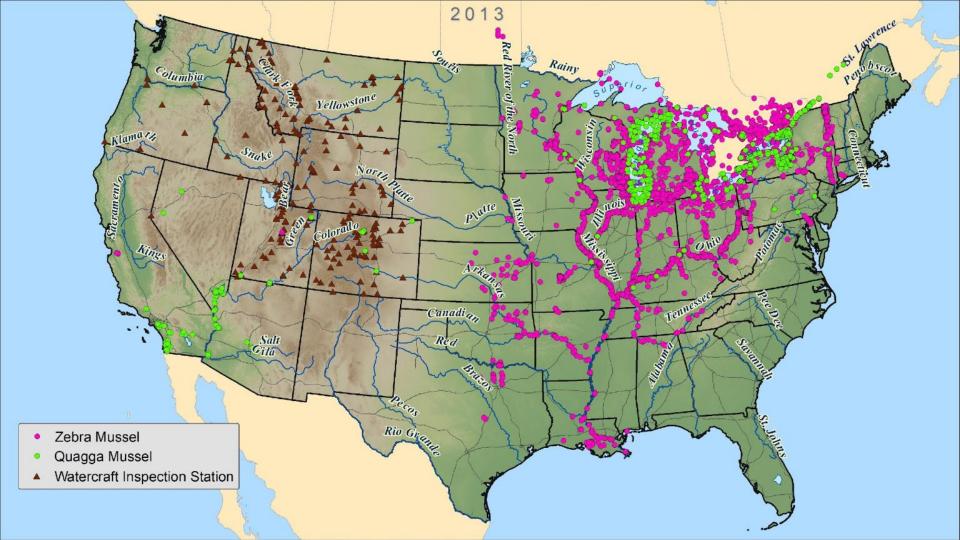


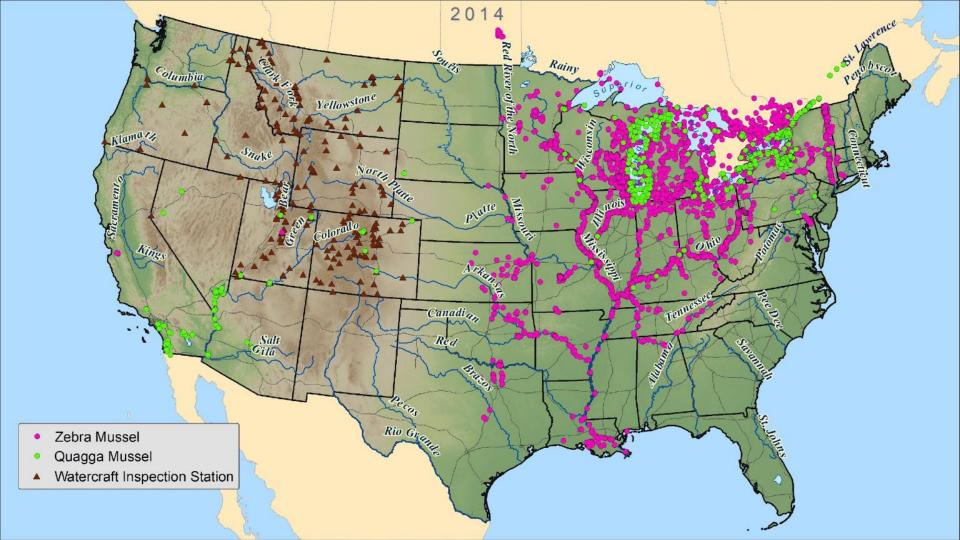


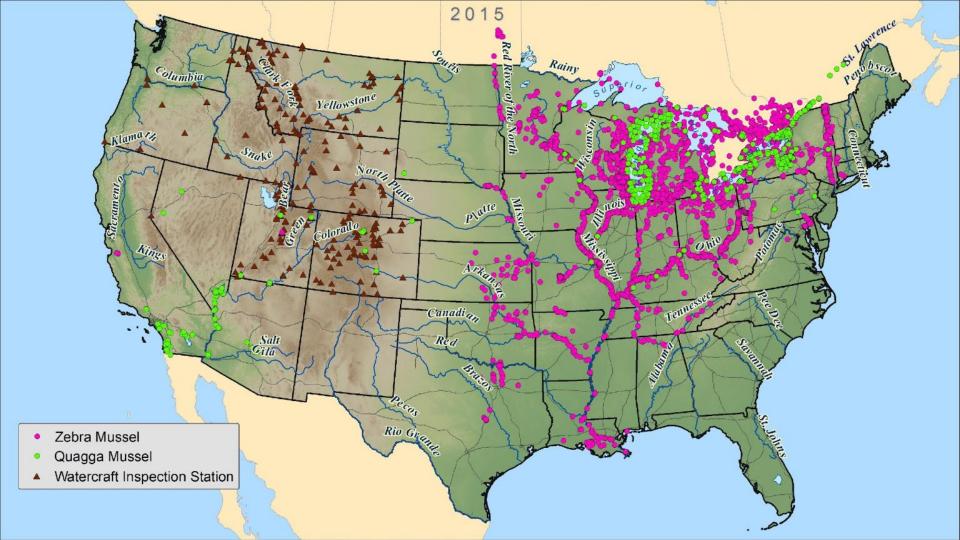


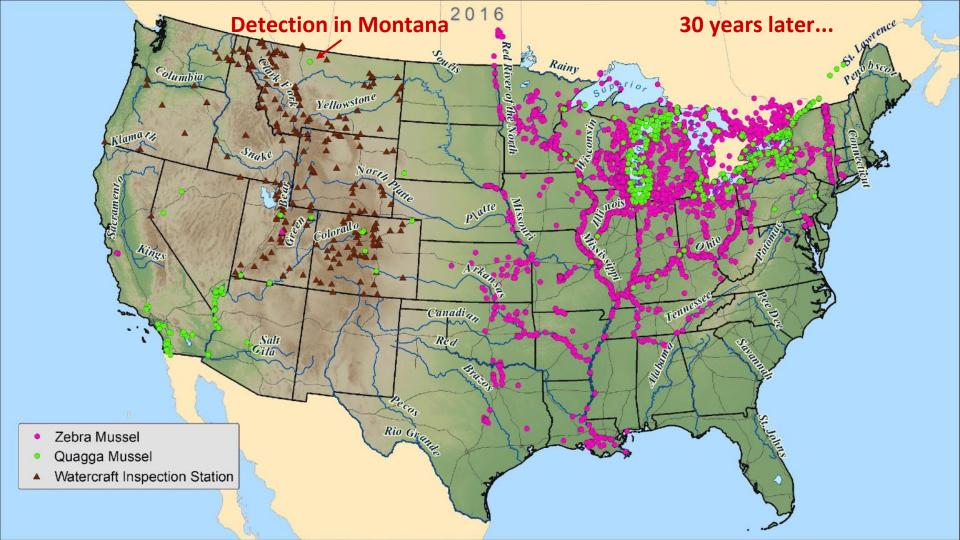


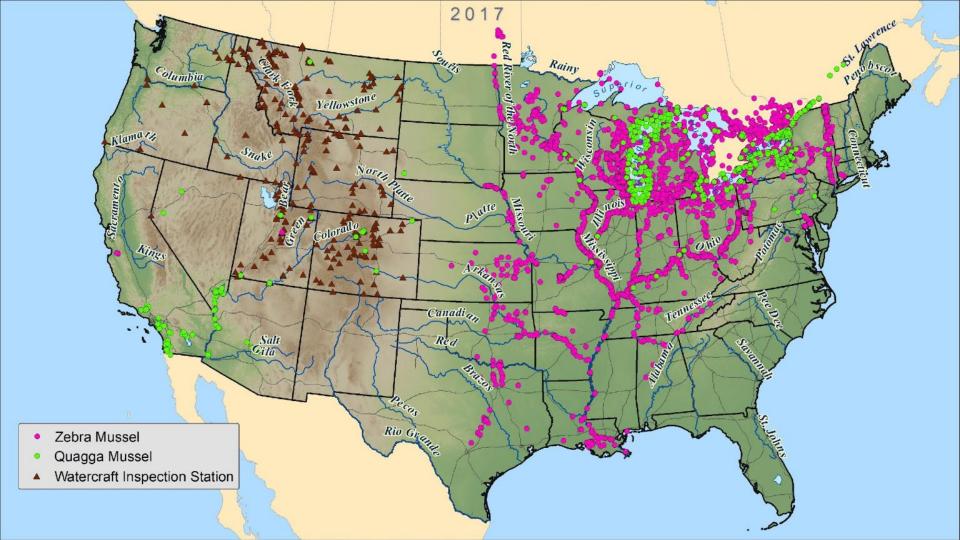


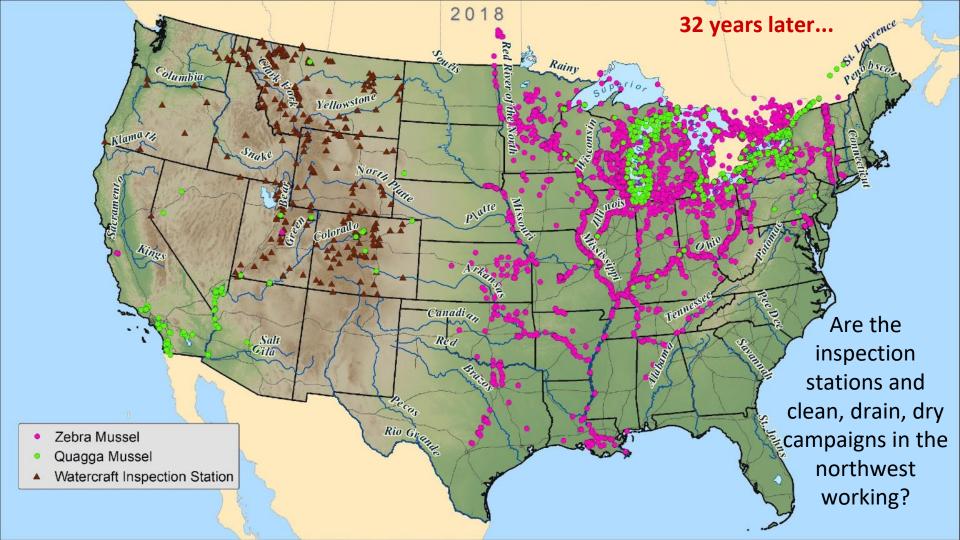


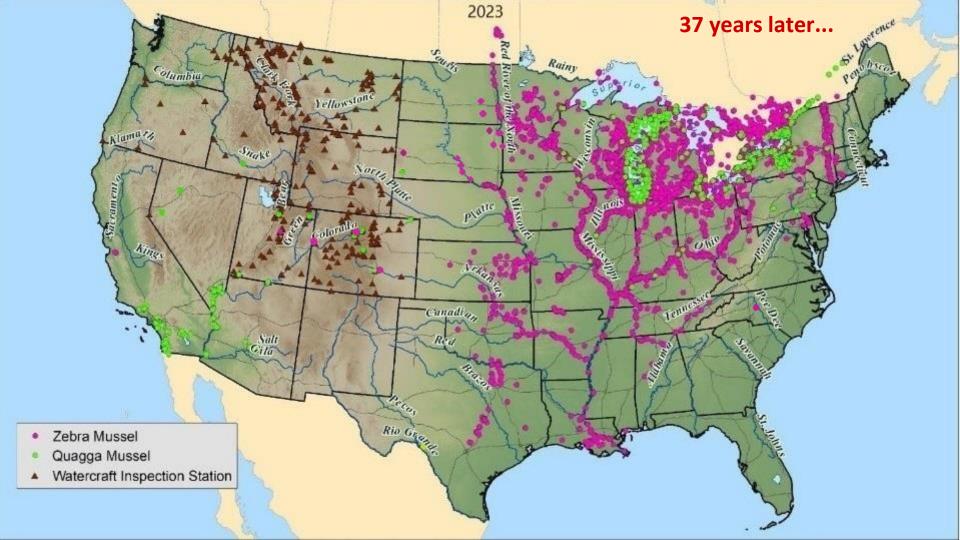


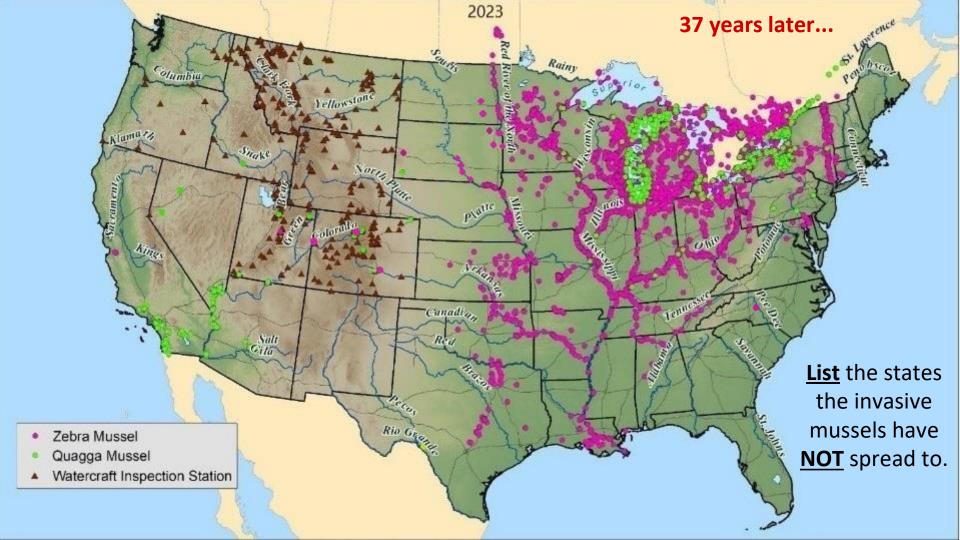


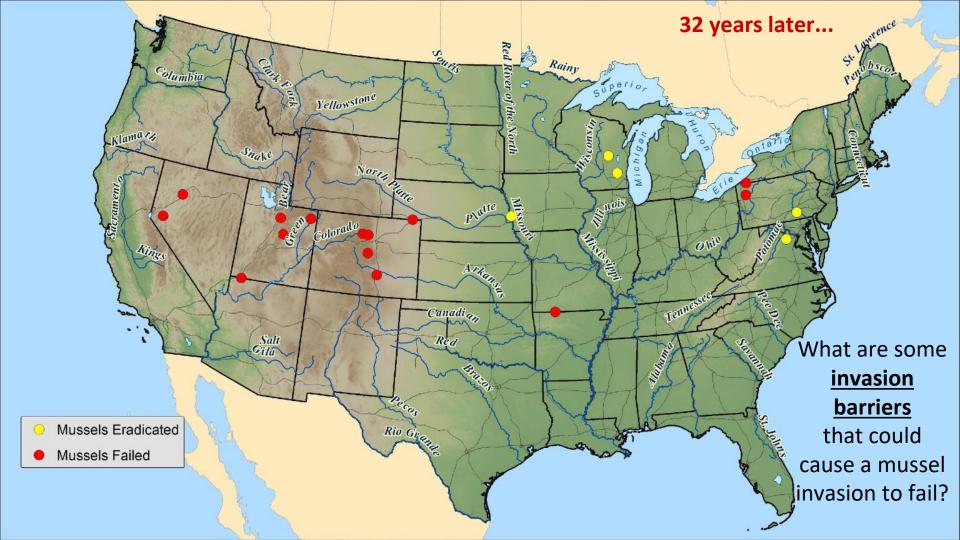














The Columbia River Basin is the last major watershed without invasive mussels!

A river basin

or

watershed

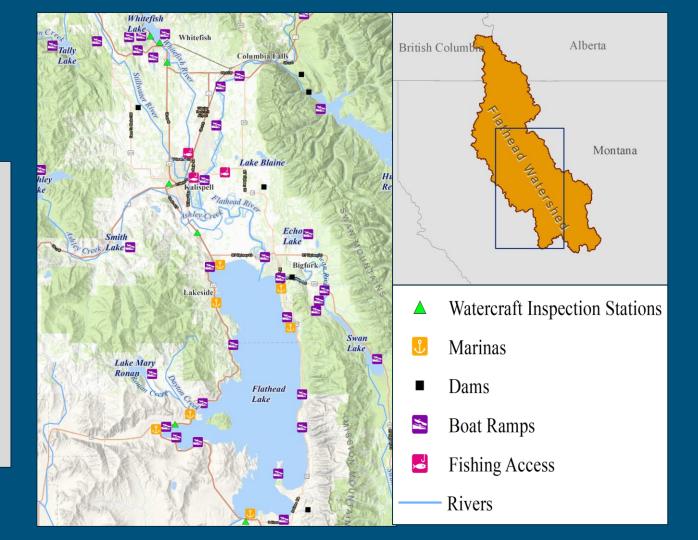
is an area of land drained by a river and its tributaries to a common outlet.





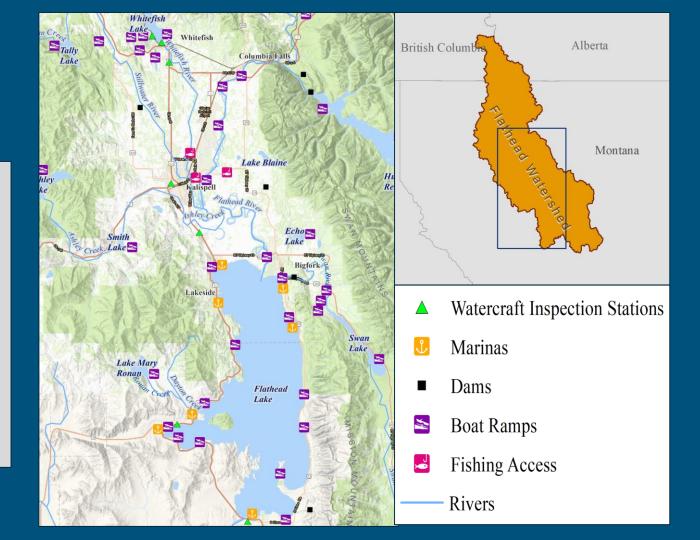
Select a

point of
introduction on
the Flathead
Region Map





Describe where
the mussels
would disperse
from that
location.






How could the

aquatic

environment

of the Flathead

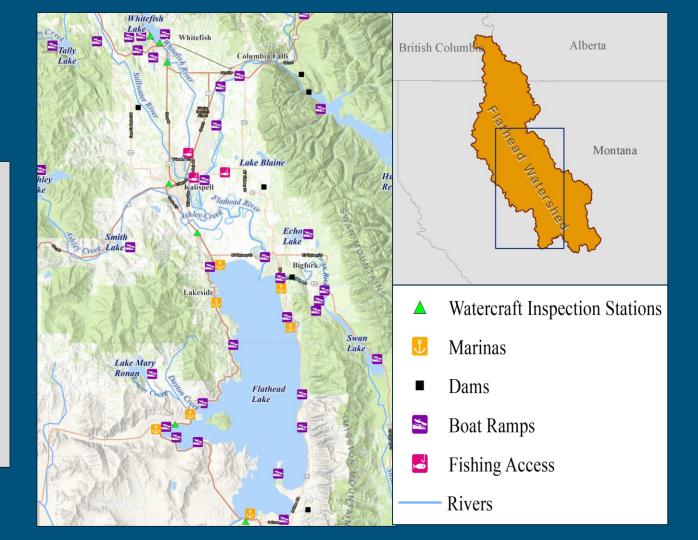
Watershed be
impacted by a
mussel invasion?





Think of a personal connection...

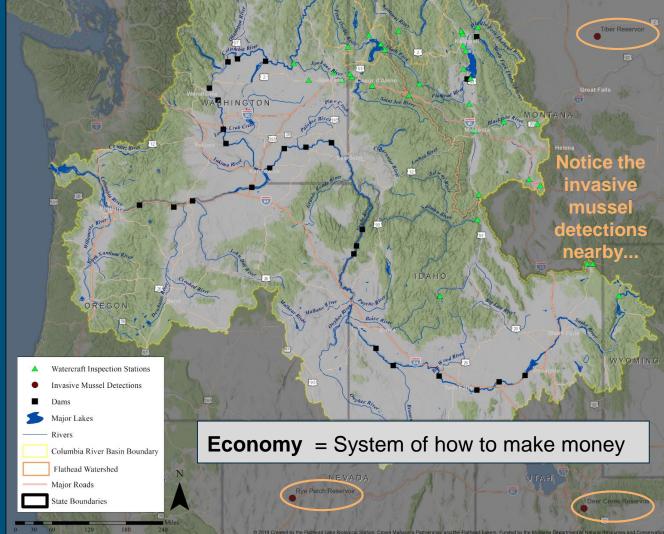
How could a mussel invasion impact someone you know?





Select a topic. Use the map to explain how the Columbia River Basin economy could be impacted by a mussel invasion?







We live near the headwaters of the Columbia River Basin...

Why should we care about a potential mussel invasion?





References

Slide #1: Map of invasive species threat by Jeffrey Dukes at Purdue University

Slide #2: Photo of zebra mussels on shell by Randy Westbrooks (Bugwood.org / Public Domain)

Slides #3-4: Photo of Black and Caspian Seas by Google Earth

Photo of Volga-Don Canal by Дмитрий Николенко (public domain)

Slide #5: Photo of quagga mussels by Great Lakes Environmental Research Laboratory (CC BY-SA 2.0)

Slide #6: Photo of zebra mussels on posts by thirdwavephoto (Wikimedia Commons / CC BY 4.0)

Photo of mussels on propeller by NPS (public domain)

<u>Diagram of zebra vs. quagga mussels by Minnesota Sea Grant (photos by John Karl)</u>

Slide #7: Drawing of cargo ship by Holly Church at FLBS (2019)

Slide #8: <u>Diagram of Great Lakes by On The World Maps</u>

Slide #11: <u>Diagrams of the ports along the Great Lakes by the Chamber of Marine Commerce</u>



References

Slide #31: Photo of paddle boarder by U.S. Dept. of Agriculture (Wikimedia Commons)

Photo of water skier by Isiwal (Wikimedia Commons / CC BY-SA 4.0)

Photo of boats at Lake McDonald by David Restivo (Wikimedia Commons / CC BY-2.0)

Photo of fly fisherman by Paul Nute (Wikimedia Commons / CC0 1.0)

Slides #8-30/32-44: Mussel detection maps by Natalie Poremba/FLB

Slide #45: Photo of Columbia River by U.S. Forest Service (Wikipedia Commons)

Slides #46-49: Flathead Lake Region map by Natalie Poremba/FLBS

Slide #50: Columbia River Basin map by Natalie Poremba/FLBS

Slide #51: Photo of zebra mussels on shell by Randy Westbrooks (Bugwood.org / Public Domain)